ENCLAVES & EXCLAVES

A TOUR OF THE WORLD'S GEOGRAPHICALLY ENGULFED AND ORPHANED PLACES

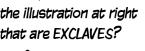
Directions: Follow the link to the online ESRI storymap about enclaves and exclaves. As you scroll through the storymap. answer the questions on the worksheet.

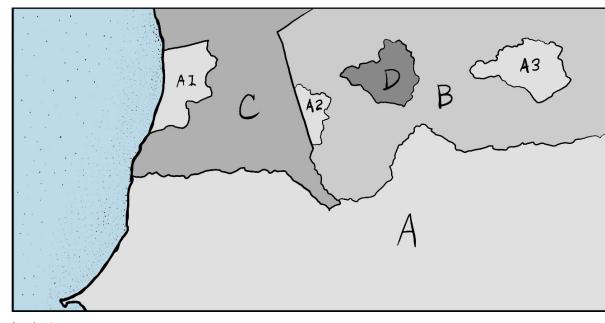
http://storymaps.esri.com/stories/2017/enclaves-exclaves/index.html

Define ENCLAVE	Define EXCLAVE

Identify the territories in the above illustration that are ENCLAVES?

Identify the territories in the illustration at right that are EXCLAVES?





Name the two ENCLAVES within Italy.

Discuss the main reason that Italy's ENCLAVES were created?

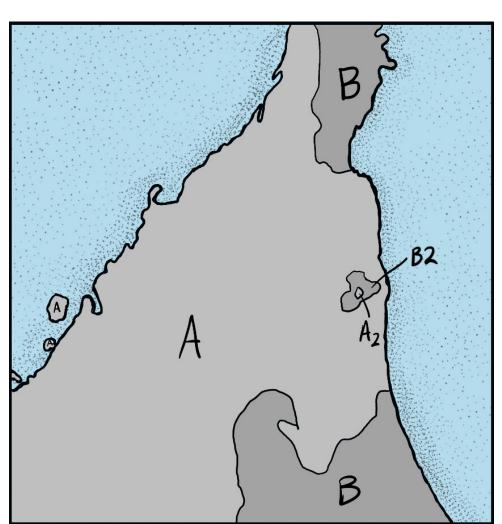
Explain why Lesotho was created as an ENCLAVE within South Africa.

Describe why Andorra is not considered an ENCLAVE?

Name a Spanish EXCLAVE that lies within the territory of France.

Name the EXCLAVE of Azerbaijan.

Discuss why this EXCLAVE played a prominent role circa 1990.



Identify proper names for the EXCLAVES in the illustration at left.

•

•

Identify proper names for the ENCLAVES in the illustration at left.

•

•

Identify the proper name for the secondorder ENCLAVE in the illustration at right.

•

